

TsunamiReady® Supporter in PR

WILDAOMARIS GONZÁLEZ RUIZ PUERTO RICO SEISMIC NETWORK

WILDA@PRSN.UPRM.EDU

787-833-8433

Workshop Objectives

Present the TsunamiReady® Supporter Program.

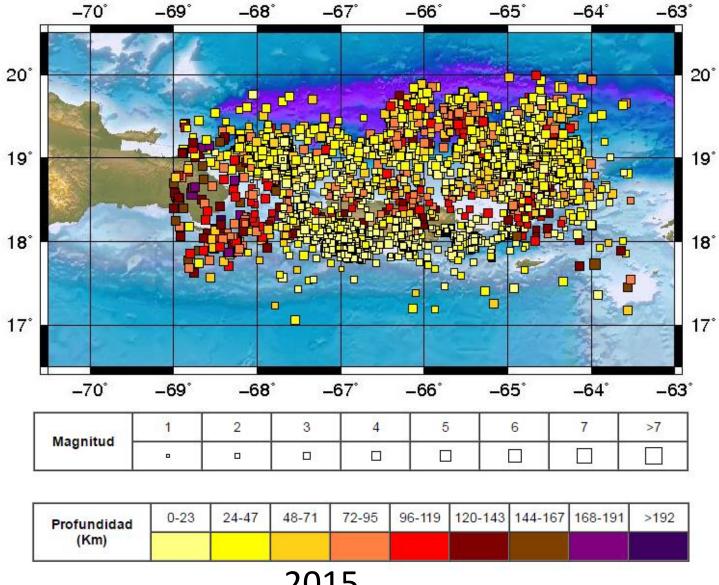
Present what we do at the Puerto Rico Seismic Network to help agencies complete the guidelines establish by National Weather Service.

Discuss some important details about tsunami preparedness.

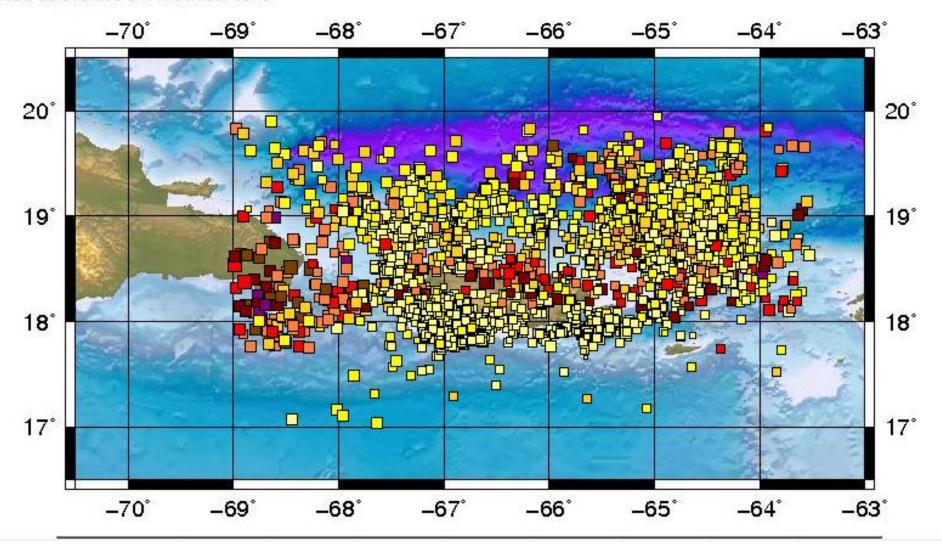
Discuss what should include the Agency Tsunami Evacuation plan.

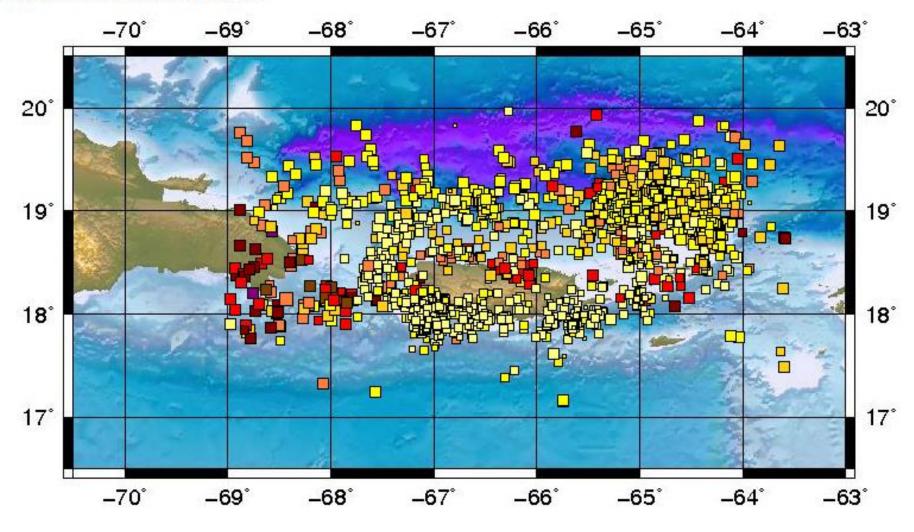
Clarifying doubts on the subject.

Discuss what the Family Evacuation plan consists of.



2015





January 1 – June 26, 2017

October 11, 1918 Earthquake












Tsunami of Japan, March 2011





Tourism affected by tsunami (Thailand)



Tsunami Hotels Status Update

PHUKET

Hotel	Status
Absolute Seapearl	Closed until further notice
Allamanda Laguna Phuket	Operating normally
Amanpuri	Still operation, flooding destroyed the gym.
Amari Coral Beach	Has been hit and sustained damage, hotel will be closed for renovation until 01 August
Andaman Beach Suites	NOT affected
Andaman Cannacia Phuket	ОК
Andaman Seaview	Operating normally
Andaman White Beach	Operating normally, not seriously damaged, just resort's dive centre.
Aquamarine Resort & Villa	NOT affected
Baan Mai	Closed until further notice
Baan Thai Beach Resort	Closed until further notice
Ban Yin Dee	Operating normally
Banyan Tree	Operating normally
Boat Lagoon	Operating normally
Burasari	Damaged, will accept bookings from 10 January onwards (but: we recommend to make bookings from 20 January onwards, to be on the safe side)
Cape Panwa	NOT affected. Operating normally.
Central Karon Village	Operating normally
Central Waterfront Suites	Operating normally
Chedi	Open, damaged. Beachfront cottages, Deluxe Category Cottages and the Beach Restaurant are badly damaged and will be repaired in low season (from May onwards). All other rooms and facilities were not affected and are fully operational.









Is your agency prepare?

What things should you consider to prepare.











Programa TsunamiReady® Supporter

TsunamiReady Supporter eligibility and designation is based on a criteria stablish by National Weather Service (NWS). The idea is to help this agencies get ready to confront a tsunami event, minimizing the potential effects and the lost of life.

Potential TsunamiReady Supporters (entities) include, but are not limited to, businesses, schools, churches, hospitals, shopping centers, malls, utilities, museums, beaches, harbors, and broadcasters/broadcast stations.

TsunamiReady Supporter designation lasts for five years.

Criteria

Make Tsunami Hazard or Evacuation Zone Map Available

Have Ways to Receive Tsunami Messages

Have Ways to Disseminate Tsunami Messages

Have Tsunami Response Plan with Evacuation Instructions

Conduct Tsunami Awareness and Preparedness Activities (Drills)

- Caribe Wave March
- Shake Out October

Mapas and Information available for visitants, employees

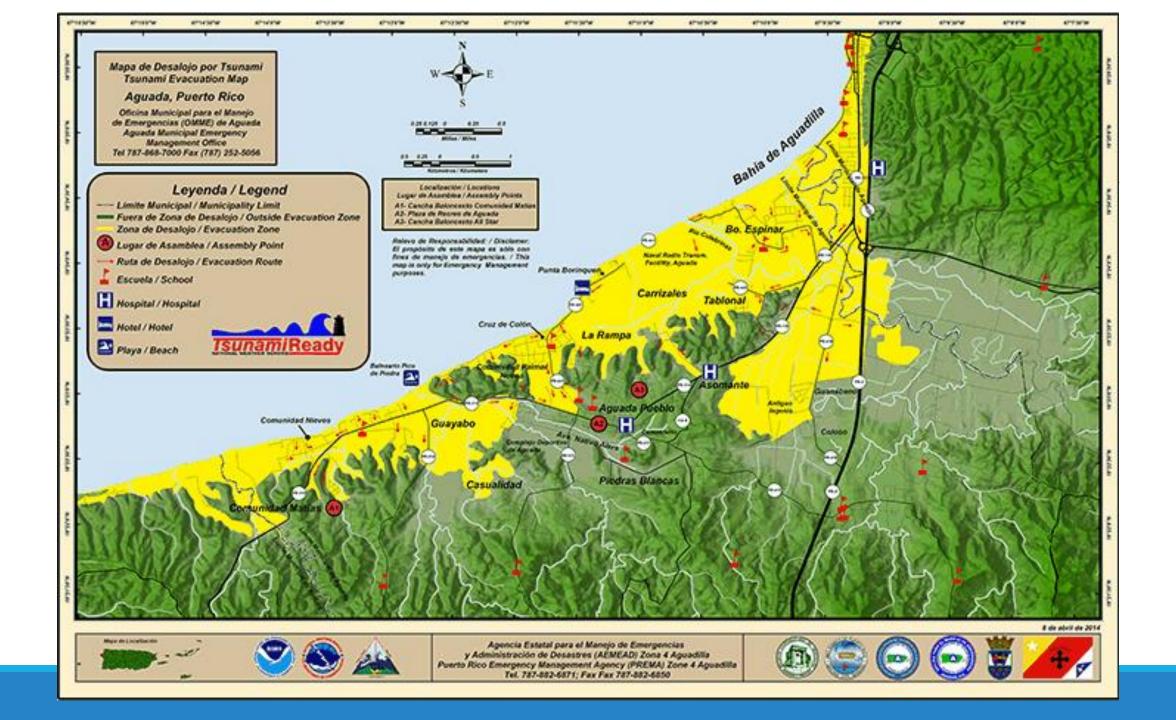
Reception

Costumer Service

Doors

Lobby

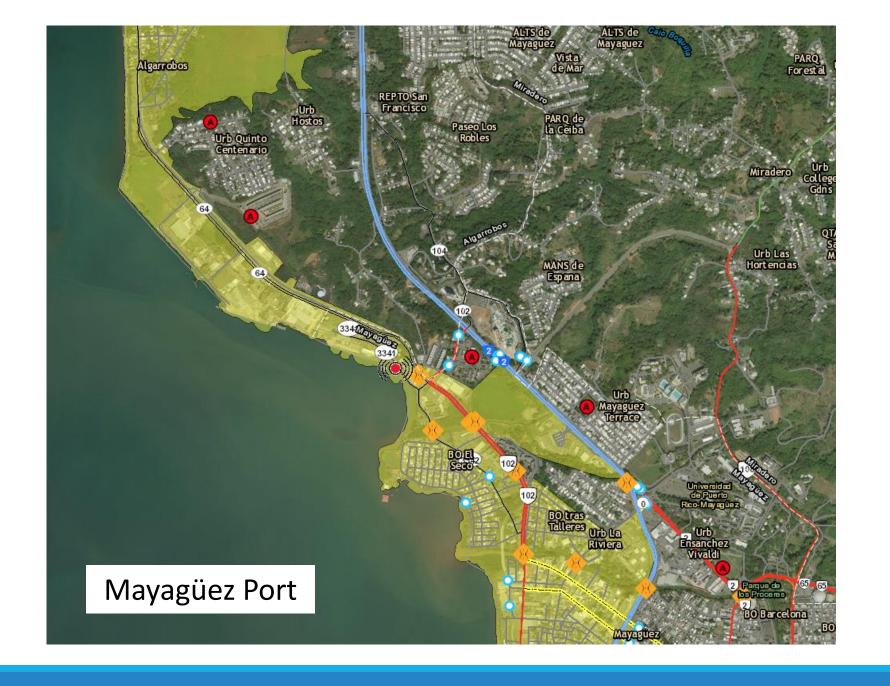













Have Ways to Receive Tsunami Messages

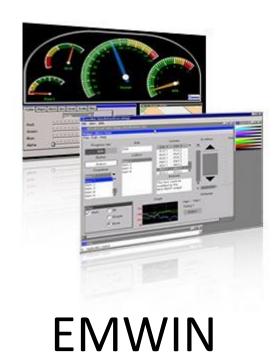














El Informe de Sismicidad para el nes de <u>marzo</u> de 2016 ya está lisponible.

lorario de visitas:

grupos deben ser por cita previa) // y J: 10:00AM-12:30PM 3: 10:00AM-12:00PM

lorario de consultas educativas: .-S: 9:00AM - 4:00PM

contacto:

787-833-8433, 787-265-5452

<u>Calendario de actividades</u>

Autorizado por la Comisión Estatal de Elecciones CEE-SA-16-893 No hay Aviso, Advertencia o Vigilancia de tsunami para Puerto Rico e Islas Vírgenes

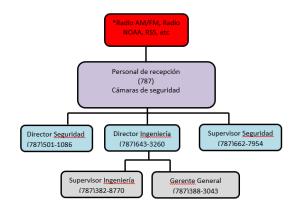




Have Ways to Disseminate Tsunami Messages











Tsunami Evacuation Plan

15

B. Procedimiento de respuesta ante un AVISO de tsunami

En caso de que el Servicio Nacional de Meteorología emita un AVISO de tsunamis activaremos el plan de respuesta de la siguiente forma:

Procedimiento (Especificar horario de trabajo)

Enumere las acciones que se llevarán a cabo, qué empleado está asignado a cada tarea y a quién debe reportar lo que haga. Si lo prefiere puede hacer un diagrama de flujo con las acciones a seguir. Si las facilidades son muy grandes puede dividir el desalojo por áreas y designar a un empleado a cada área si es posible (por eso en los ejemplos de algunas tareas en la siguiente tabla verá tareas repetidas). Añada o quite cuantas tareas guste. Recuerde que lo más importante es desalojar a las personas del área que podría inundarse (zona de desalojo).

Tarea	Persona encargada	Persona a quien reportará hallazgos
Comenzar el árbol de llamadas	Ej. Recepcionista de turno	
Cerrar las lineas de gas		
Activar la alarma, timbre, altoparlante, intercomunicador o campana		
Bajar los interruptores de electricidad (panel eléctrico)		
Recorrer el área notificando de la alerta con sirenas móviles (ej. carro golf)		
Ej. Dirigir a los huéspedes por la ruta de desalojo del área <u>del primer piso</u> hacia lugar de reunión en el estacionamiento		
Dirigir a los huéspedes por la ruta de desalojo del áreahacia		
Dirigir a los huéspedes por la ruta de desalojo del área		
Cargar la mochila de seguridad con kit de primeros auxilios		

Drills


PRSN promote 2 drills per year:

- -Caribe Wave –March
- -Shake Out October





Training for employees



> Name (s) of your net (-1-				
> Name (s) of your pet (s):					
> Items in your pet's ba	ckpack:				
□ Food □ Water	□ Collar □1	Гад	B		
 Person you will contact 	ct after the emergen	cy, that lives	out of country:		
Name:	R	elationship: _			
Phone number (s):					
the hours everyone w	ill be there:		e/If everyone at different places) and		
➤ Emergency phone num	nbers:				
Agency	Phone i	number	Location		
Police					
Firefights					
Emergency Manager Office OMME					
Medical Emergency					
Hospital					
➤ Refuge close to your h		your house is	; in coastal area):		
Family member (s) with spec Name:			Remember that during the emergency easier the communication using tex		
Dr:Office number:			By: Wildaomaris González Ruiz Puerto Rico Seismic Network		

QUESTIONS